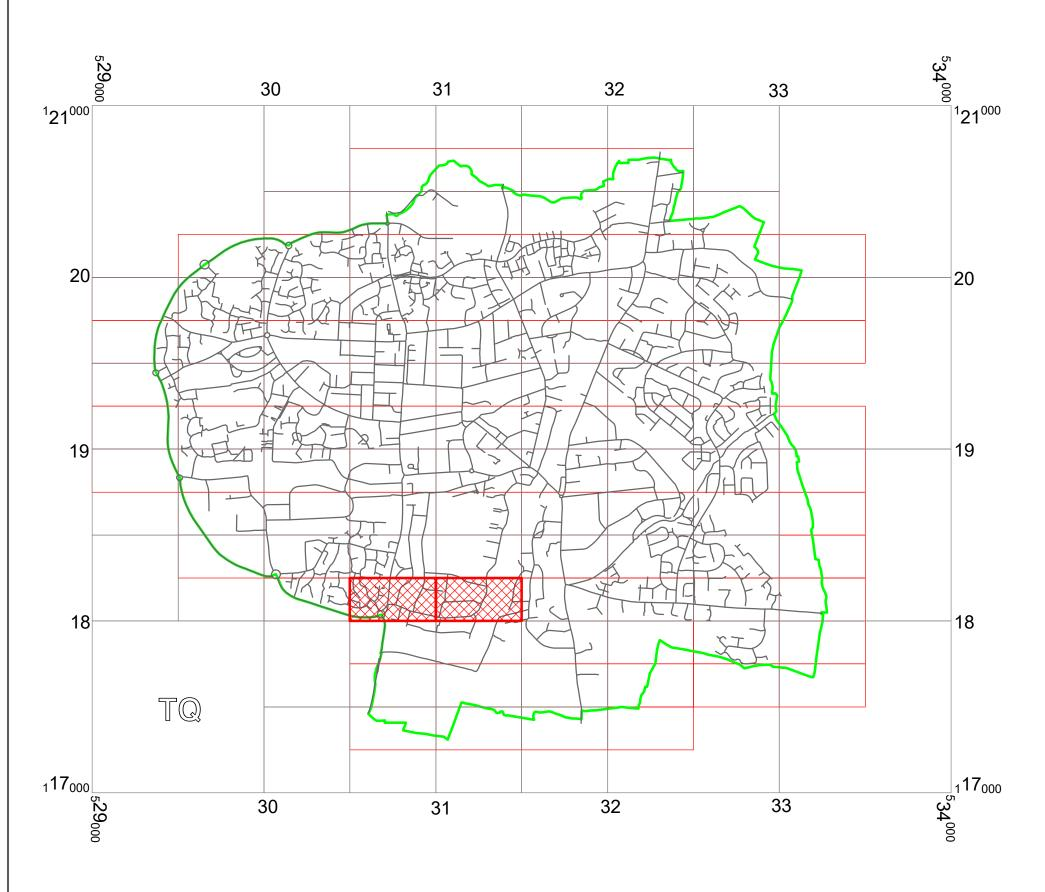
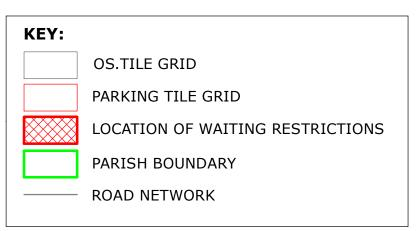




BURGESS HILL: LOCATION OF WAITING RESTRICTIONS







West Sussex County Council
Highways & Transport
The Grange
Tower Street
Chichester
West Sussex

PO19 1RH

WEST SUSSEX COUNTY COUNCIL
((MID SUSSEX DISTRICT)(PARKING PLACES & TRAFFIC
REGULATION)(CONSOLIDATION NO.2) ORDER 2006)
(BURGESS HILL: CHANCTONBURY ROAD AND ADJOINING
ROADS AMENDMENT) ORDER 2020

LOCATION OF WAITING RESTRICTIONS



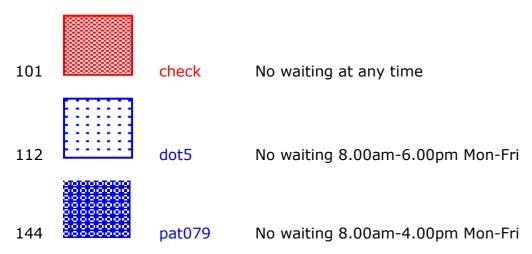
Reproduced from or based upon 2018 Ordnance Survey mapping with permission of the Controller of HMSO (c) Crown Copyright reserved. Unauthorised reproduction infringes Crown copyright and may lead to prosecution or civil proceedings West Sussex County Council Licence No. 100023447

SCALE: 1:22000 DATE: 10.02.2020

Key for Waiting Restrictions

All areas over which the provision of the orders apply are defined by the shaded areas as shown on the following plans plus a contiguous area not indicated on the plans of verge and/or footway between the carriageway edge and the highway boundary. The plans in this schedule are based upon grid references of the Ordnance Survey National Grid defined by the OSGB 36 triangulation.

Prohibition of waiting



WEST SUSSEX COUNTY COUNCIL ((MID SUSSEX DISTRICT) (PARKING PLACES & TRAFFIC REGULATION) (CONSOLIDATION NO.2) ORDER 2006)

(BURGESS HILL: CHANCTONBURY ROAD AND ADJOINING ROADS AMENDMENT) ORDER 2020

West Sussex County Council in exercise of their powers under Sections 1 (1) 2 (1) and (2), 4 (2), 45, 46, 49 and 53 and Part IV of Schedule 9 of the Road Traffic Regulation Act 1984 ("the Act") as amended and of all other enabling powers and after consultation with the Chief Officer of Police in accordance with Part III of Schedule 9 to the Act hereby make the following Order:-

- This Order shall come into operation on the Tenth day of February 2020 and may be cited as "West Sussex County Council ((Mid Sussex District) (Parking Places & Traffic Regulation) (Consolidation No.2) Order 2006) (Burgess Hill: Chanctonbury Road and Adjoining Roads Amendment) Order 2020".
- The "West Sussex County Council (Mid Sussex District) (Parking Places & Traffic Regulation) (Consolidation No.2) Order 2006" is hereby amended by the replacement of the plan specified in the First Schedule to this Order, with the plan specified in the Second Schedule, attached hereto.
- The "West Sussex County Council (Mid Sussex District) (Parking Places & Traffic Regulation) (Consolidation No.2) Order 2006" is hereby amended by the insertion of the plan specified in the Third Schedule to this Order, attached hereto.

FIRST SCHEDULE Plan to be Replaced

TQ3118SWS (Issue Number 2)

SECOND SCHEDULE Replacement Plan

TQ3118SWS (Issue Number 3)

THIRD SCHEDULE Plan to be Inserted

TQ3018SES (Issue Number 1)

THE Common Seal of THE WEST SUSSEX COUNTY COUNCIL was hereto affixed the

day of To

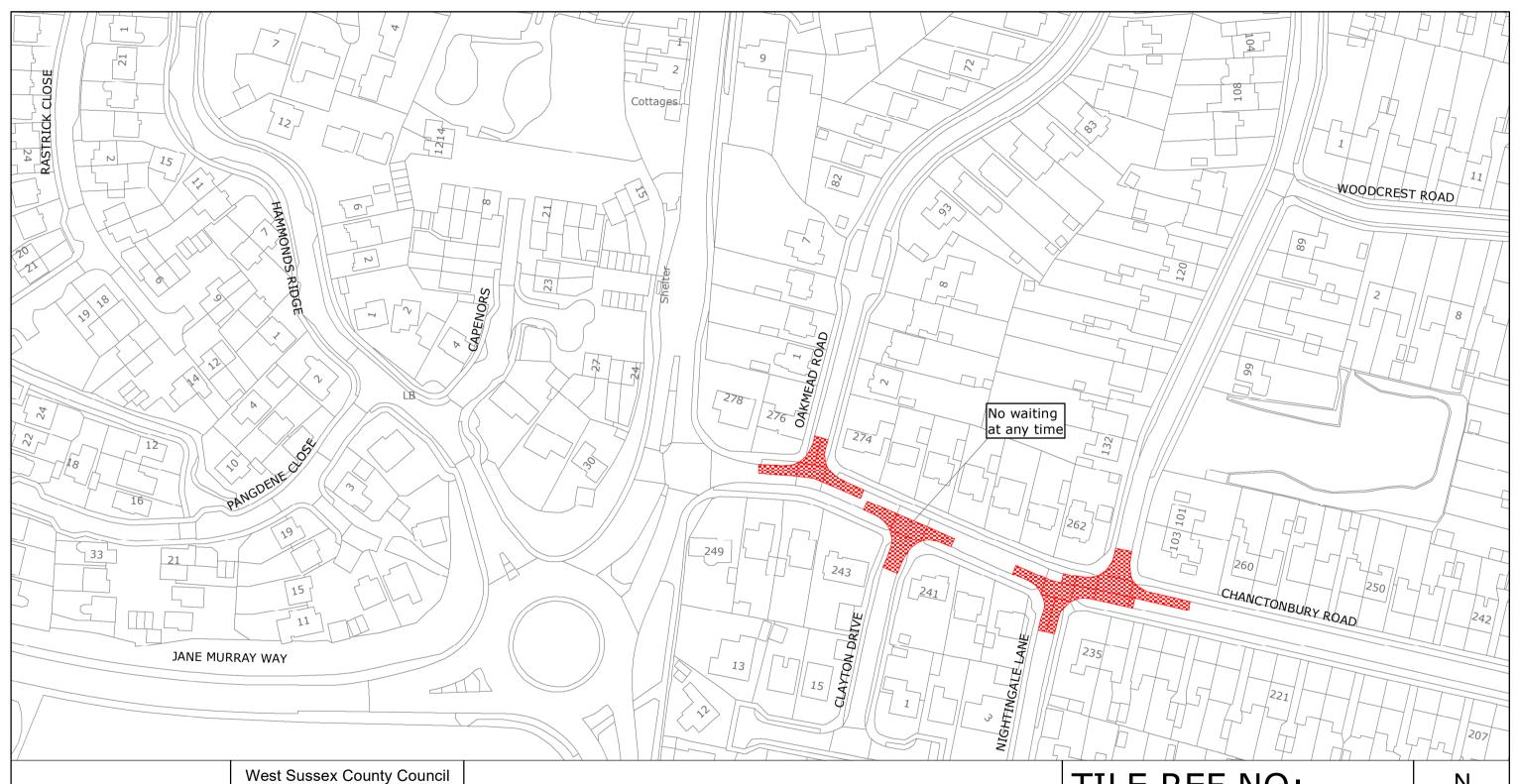
FEBRUARY 2020

Authorised Signatory CMS1901-MM

the br

26946/7

04/08 RELECTED ANTHORNY





West Sussex County Council Highways & Transport The Grange Tower Street Chichester West Sussex PO19 1RH

MID SUSSEX DISTRICT: BURGESS HILL

WAITING RESTRICTIONS

Reproduced from or based upon 2020 Ordnance Survey mapping with permission of the Controller of HMSO (c) Crown Copyright reserved.

Unauthorised reproduction infringes Crown copyright and may lead to prosecution or civil proceedings West Sussex County Council Licence No. 100018485

TILE REF NO: TQ3018SES

SHEET ISSUE NO 1 SHEET ACTIVE FROM - 10/02/2020 SCALE: 1:1250 at A3 size

